

Attention Please! Important Instructions!

This eBook utilizes Presari -- a specialized search tool that lets you choose where you get information from on the Internet.

This is an interactive eBook - an eLearning search tool that searches the Internet for you.

Presari operates like a TV remote control for search engines.

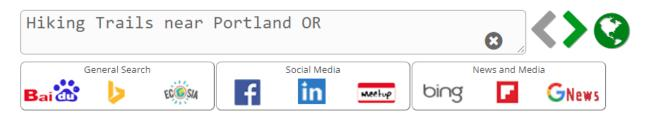
The keywords are ready to use. No typing is needed.

Every destination link opens a Presari page just like this one:

Hiking Trails near Portland OR

Hiking Trails near Portland OR Shared on 01/02/2021

Custom Search using <u>Hiking</u> Group in <u>Outdoors - Hiking & Travel</u> Preset 😯



You get to choose: General Search engines, social media, news search engines and much more.

Choice is power. Knowledge creates opportunity. That is the miracle of this technology that is at your fingertips.

Click or touch. That's all you need to do.

Get ready. You are about to go on an incredible elearning adventure.

Digital Hikers Guide to Oregon

Contents		
Introduction	1	
What is Presari?	1	
Speed up your online research.	1	
Using this Guide is Easy	2	
Get the Most Out of Your Technology	3	
Use the Tools	3	
Which is Better Google or Bing?	4	
Get Hiking Trail Maps with CalTopo	6	
Expanding Your Knowledge	7	
The Digital Hiker's Guide to Oregon	8	
Statewide Perspective	8	
Northern Coast	9	
Portland	14	
Columbia Gorge	18	
Northeastern	22	
Willamette Valley	27	
Central Oregon	32	
Southern Coast	36	
Southern Oregon	39	
South Central/Southeastern	43	
About the Creator	49	
How Presari Was Created	49	

Copyright Page	57
Acknowledgements	58
Please Tell Me What You Think!	60

What is Presari?

This ebook utilizes a Presari a specialized search tool that lets you choose where you get information from on the Internet.

This is an ebook that searches the Internet for you.

No typing is needed. Just click or touch.

Presari operates like a TV remote control for search engines.

You click or touch a keyword a like this:

Hiking Trails near Hood River OR

Hiking Trails near Hood River OR Shared on 01/02/2021



You can see three categories of choices:

- Social Media Facebook, Instagram, Twitter, LinkedIn and more.
- News Media Google news, Bing News, prime news media and more.

Click or touch a search engine icon, and your results open for you. Voila.

Now you can always pick Google or Bing to deliver you information. You can also select other sources of information depending on what you want.

Speed up your online research.

You can go really fast if you want to.

Try this: Hold down the Command Key ("Command + Click" on a Mac) or the Control Key ("Control + Click" on a PC) while you click or touch one source icon after another. Like magic - they will all open. This helps you speed up your research with no extra typing. Having choice is nice. And you can zoom.

The name Presari comes from the word "impresario" – the person who presents art, science, music – to the public. I define the word Presari to mean "knowledge creates opportunity".

Presari's overriding purpose is to present to you the best knowledge, news and people fast, so you can get the most out of your technology and your time.

Words matter. Keywords have power. Knowledge creates opportunity.

You know the power of one good search. You can buy a pizza, watch a video, find help with a problem or find a trail map to go on a hike, even get life-saving information. It can be magic.

This digital guide contains the search words you need. The multi-word keywords are ready to use. You can select the most current search results from the Internet, in real time, from anywhere on your computer, your laptop, or your smart phone.

No typing is needed. Just click or touch.

Using this Guide is Easy

You have miracle technology at your fingertips. This ebook helps you get the most out of it.

Get online. You can use a computer, a laptop, notebook or your smart phone in either a PDF file or Kindle as long as you can read the file and are connected to the Internet.

Open this ebook. Look at the Table of Contents.

Swipe or scroll. Pick a destination. Click or touch an icon.

Learn, Unlearn, Relearn,

Make a plan. Take action. Improve everything.

Enjoy your life. Share the joy. Repeat.

No typing is needed. The destination keywords are organized and arranged for you by region in the Table of contents.

Step 1: From the Table of Contents, click or touch the type of destination or the region you are interested in. The right page in the digital guide then opens up.

Step 2. Click or touch any desired destination and Presari opens up.

Step 3: Click or touch a search engine icon and your results open up.

This guide is organized by the types of Federal and State Managed designations, then by city and county and other outdoor recreation topics, within each region. These include:

- Statewide Perspective
- National Parks
- National Monuments

- National Forests
- National Wilderness Areas
- National Recreation Areas
- National Wildlife Refuges
- National Wild & Scenic Rivers
- National Scenic Highways, Rivers, and Trails,
- State Parks, State Forests, State Wildlife Areas, State Recreation Areas
- Parks and Hiking Trails near the Major Cities & by County
- Hiking Trails near Mountain Passes and Mountain Peaks
- Snowshoeing, Cross-Country Skiing and Sno-Parks
- Hiking Clubs
- ADA Accessible Parks, Hiking Trails, Camping and Fishing
- CalTopo Maps

Adjacent hiking destinations in nearby areas in Oregon and Idaho are included.

The key word "hiking trails" were added to the search queries and then carefully tested to make sure they deliver appropriate results.

Bottom line: Click or touch a destination, then click or touch a search engine icon.

Get the Most Out of Your Technology

Choose the Source of Information

For every destination in this guide Presari lets you select where you get information from. You can choose the source to satisfy your particular need for information. You can quickly search:

General Search - Google, Bing, Wikipedia, others – the results are different and you will find that some are better than others. Each search engine offers different results.

Social Media - Find what people are saying with Facebook, Twitter, You Tube, LinkedIn, and other social media. You can see the history of posts as well as in real time.

News Media - Find the latest media coverage with Google News and Bing News and newspapers, magazines, news services & syndicates, radio shows, TV shows, and news and other websites, blogs, and podcasts. You can also select media from all over the nation and even from all over the world.

Use the Tools

Search engines have created numerous tools to help you refine the results you get.

You can refine your results so that you learn the way you prefer to learn. The navigation menu lets you select articles, images, video, and much more.

You can also use the time tools, to filter the results so that the results you see cover the time period you seek. This can be the past year, month, past 24 hours, or any time frame you choose.

Each search engine has different tools.

Some social media have tools that allow you to refine your results by the type of posts, by location, by time, and other ways.

Facebook and LinkedIn have tools that let you identify the groups and organizations.

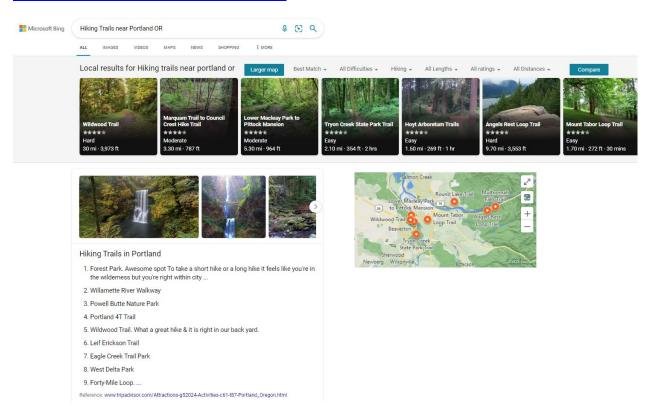
Which is Better Google or Bing?

As you search, pay close attention to the differences in the results delivered by the different search engines.

In some areas Google really shines. You can find curated articles by travel writers from sites like Trip Advisor, travel magazines, and local experts.

In other keyword topics, particularly for travel, Bing has developed special interactive tools that Google does not offer. The Google Map and results tends to show the local parks and contains less specific hiking trail locations, descriptions and other trail and travel related information. Bing really shines with the results it delivers for parks and outdoor recreation, and other travel destination search efforts.

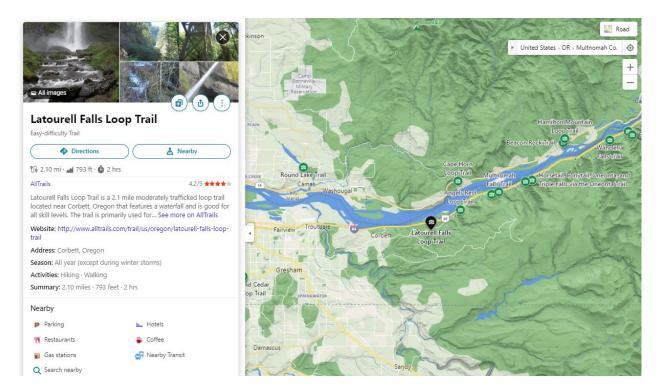
Hiking Trails near Portland OR (Bing Maps)



The Bing Interactive Maps are way better for hikers compared to Google. The Bing Interactive map is a digital hiker's guide that with interactive dynamic map capabilities that offer photos and trail

information. The selections you make in the drop-down filters change the destinations that are revealed on the dynamic map.

The Bing Map is a dynamic interactive map with filter drop downs and links to trail maps, and much more.



You will need to recognize that not everything on the Internet is free. Google and Bing link to websites that may charge for access to their maps and information. Signing up and becoming a member will be required at hiking trail web sites like AllTrails, Gaia, NatureAtlas, TrailLink and others for you to get full access to the detailed maps and tools that are available on their sites.

The Bing Map is a dynamic with filter drop downs and links to trail maps, and much more. One Click, Two Clicks, Three Clicks, More

You know that Internet has answers to your questions. But finding the right information in a vast everchanging universe of information can be challenging. You can get led astray if you don't know where you are going or get distracted along the way.

In this guide, you can usually get to the most helpful information within three to four clicks.

Get Hiking Trail Maps with CalTopo

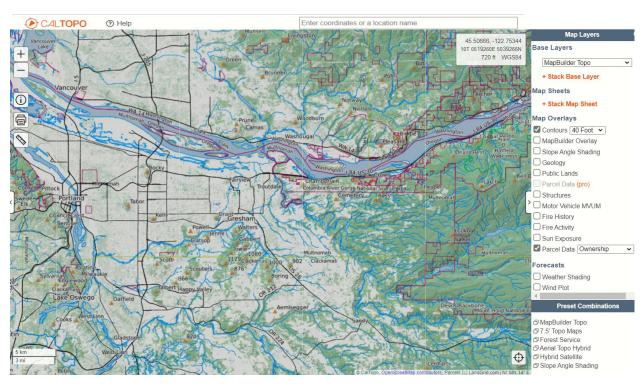
Caltopo is a truly remarkable interactive website that allows you to quickly and easily create unique customized maps to meet your needs. With Caltopo you can pick and choose the map layers you want from an amazing array of map resources.

This guide contains Presari links that offer results that place you right on CalTopo maps.

CalTopo in Oregon

Once you get to on any CalTopo map, you can drag and zoom the map to wherever you want to really focus on. You can also then tailor the map and select from a number of trail maps, federal government maps, aerial photos, slope angles, weather, geology, and many other layers of data.

If you need a really detailed map of another specific location, you can also add the keyword "CalTopo" to any named location and then do your search at Google or Bing. The CalTopo linked site should be on the first page of the results near the top. The Google results also list numerous CalTopo maps that have been created and uploaded by users.



How to Use Caltopo

Expanding Your Knowledge

This guide can be used as a launching pad to open up the doors to knowledge on anything you are interested in. Here are some useful techniques that can help you continue your research.

Modify the Keywords

From every Presari search page, when you click or touch a search engine icon, you will see the keywords are loaded directly into the search page of the website you chose.

You can add, to, modify or trade out any of the keywords yourself.

You can change the location, from Mount Rainier National Park to any other location.

You can change out the words Hiking Trails to any particular topic you are interested in:

Here are just some options for you to play with:

Biology, botany, ecology, geology, geology maps, geography, geomorphology, cultural resources, history, plants, wildlife, waterfalls, photography, swimming holes, best places to watch the sunrise, best places to watch the sunset, and anything else you can think of.

You can do this on any search page you are located on.

With a Presari membership, you can modify the keywords on the Presari page and avoid retyping on other search engines.

Hit the Home Page Buttons

Once you land on any website, you can always click on that sites home page button. This lets you see everything they have available. If you like what you see, and are interested in what they offer, delve in. Enjoy what they offer and indulge yourself.

Share the Presari Page

There is a share button on every Presari page that allows you to send the page to anyone you want by email, or social media.

This allows you to give the gift of knowledge to anyone who needs the help or can benefit from the information you have at your fingertips.

Save Time - Improve Your Life - Join Presari

With a Presari membership you can modify the keywords right from the Presari pages in this guide.

Memberships come with a dozen pre-loaded presets, which are search dashboards where the search engines have been pre-selected by topic. They cover things like Hiking and Travel, Fitness, Lifestyle, Health, Business, Money, Jobs, Marketing, Science, Technology, Legal, Shopping and more.

You can tailor and customize your own search dashboards, organize and save your keywords as favorites, use a vast library of keywords by topic, and share and post Presari pages by email and social media to help others.

For more information visit www.Presari.com

Statewide Perspective

National Parks in Oregon

National Forests in Oregon

National Wilderness Areas in Oregon

National Wilderness Study Area in Oregon

National Outstanding Natural Areas in Oregon

National Scenic Highways in Oregon

National Historical Parks and Historic Sites in Oregon

National Historic Trails in Oregon

National Scenic Trails in Oregon

National Wild & Scenic Rivers in Oregon

National Wildlife Refuges in Oregon

State Parks in Oregon

State Forests in Oregon

State Fish Hatcheries in Oregon

State Scenic Viewpoints in Oregon

State Scenic Corridors in Oregon

State Recreation Sites in Oregon

State Recreation Areas in Oregon

State Natural Areas in Oregon

Waysides in Oregon

Scenic Viewpoints in Oregon

State Natural Sites in Oregon

Interpretive Centers in Oregon

Guided Ocean Viewpoints in Oregon

Beach Access in Oregon

Cities in Oregon

County Parks in Oregon

Snowshoeing in Oregon

Cross Country Skiing in Oregon

Hiking Clubs in Oregon

ADA Accessible in Oregon

CalTopo in Oregon

Northern Coast

National Forests

Siuslaw National Forest Hiking Trails

National Wilderness Areas

Cummins Creek Wilderness Area Hiking Trails

Drift Creek Wilderness Area Hiking Trails

Rock Creek Wilderness Area Hiking Trails

National Outstanding Natural Areas

Valley of the Giants Outstanding Natural Areas Hiking Trails

Yaquina Head Outstanding Natural Areas Hiking Trails

National Scenic Highways

Pacific Coast Scenic Byway

National Historical Parks and Historic Sites

Lewis and Clark National Historical Park Hiking Trails

National Historic and Scenic Trails Hiking Trails

Lewis and Clark National Historic Trail Hiking Trails

Oregon National Historic Trail Hiking Trails

National Wild & Scenic Rivers

North Fork Smith River Hiking Trails

National Wildlife Refuges

Cape Meares National Wildlife Refuge Hiking Trails

Nestucca Bay National Wildlife Refuge Hiking Trails

Oregon Coast National Wildlife Refuge Hiking Trails Complex

Siletz Bay National Wildlife Refuge Hiking Trails

Three Arch Rocks National Wildlife Refuge Hiking Trails

State Parks

North

Bob Straub State Park Hiking Trails

Cape Lookout State Park Hiking Trails

Ecola State Park Hiking Trails

Fort Stevens State Park Hiking Trails

Nehalem Bay State Park Hiking Trails

Oswald West State Park Hiking Trails

Central

Beaver Creek State Natural Area Hiking Trails

Beverly Beach State Park Hiking Trails

Carl G. Washburne Memorial State Park Hiking Trails

Ona Beach State Park Hiking Trails

South Beach State Park Hiking Trails

State Forests

McDonald State Forest Hiking Trails

Tillamook State Forest Hiking Trails

01 1	_			2 1		
Stat	P F	ısn	на	tci	ner	IPS

Elk River State Fish Hatchery

Fall Creek State Fish Hatchery

Roaring River State Fish Hatchery

Trask River State Fish Hatchery

Scenic Viewpoints

Bradley State Scenic Viewpoint Hiking Trails

Cape Meares State Scenic Viewpoint Hiking Trails

Scenic Corridor

H. B. Van Duzer Forest State Scenic Corridor Hiking Trails

Recreation Site

Arcadia Beach State Recreation Site Hiking Trails

D River State Recreation Site Hiking Trails

Del Rey Beach State Recreation Site Hiking Trails

Hug Point State Recreation Site Hiking Trails

Manhattan Beach State Recreation Site Hiking Trails

Neskowin Beach State Recreation Site Hiking Trails

Oceanside Beach State Recreation Site Hiking Trails

Roads End State Recreation Site Hiking Trails

Sunset Beach State Recreation Site Hiking Trails

Tolovana Beach State Recreation Site Hiking Trails

Recreation Area

Devils Lake State Recreation Area Hiking Trails

Munson Creek Falls State Natural Site Hiking Trails

Sitka Sedge State Natural Area Hiking Trails

Natural Area

Cape Kiwanda State Natural Area Hiking Trails

Clay Myers State Natural Area at Whalen Island Hiking Trails

Saddle Mountain State Natural Area Hiking Trails

Wayside

Ellmaker State Wayside Hiking Trails

Scenic Viewpoint

Boiler Bay State Scenic Viewpoint Hiking Trails

Heceta Head Lighthouse State Scenic Viewpoint Hiking Trails

Muriel O. Ponsler Memorial State Scenic Viewpoint Hiking Trails

Neptune State Scenic Viewpoint Hiking Trails

Otter Crest State Scenic Viewpoint Hiking Trails

Rocky Creek State Scenic Viewpoint Hiking Trails

Recreation Site

Agate Beach State Recreation Site Hiking Trails

Beachside State Recreation Site Hiking Trails

Driftwood Beach State Recreation Site Hiking Trails

Governor Patterson Memorial State Recreation Site Hiking Trails

Lost Creek State Recreation Site Hiking Trails

Seal Rock State Recreation Site Hiking Trails

Smelt Sands State Recreation Site Hiking Trails

Stonefield Beach State Recreation Site Hiking Trails

W. B. Nelson State Recreation Site Hiking Trails

Yaquina Bay State Recreation Site Hiking Trails

Recreation Area

Fogarty Creek State Recreation Area Hiking Trails

Gleneden Beach State Recreation Site Hiking Trails

Yachats State Recreation Area Hiking Trails

Natural Sites

Darlingtonia State Natural Site Hiking Trails

Tokatee Klootchman State Natural Site Hiking Trails

Yachats Ocean Road State Natural Site Hiking Trails

Devils Punch Bowl State Natural Area Hiking Trails

Interpretive Center

Alsea Bay Historic Interpretive Center Hiking Trails

Guided ocean Viewpoint

Whale Watching Center Hiking Trails

Beach Access

South Jetty (South Beach) Hiking Trails

Cities

Hiking Trails near Astoria OR

Hiking Trails near Tillamook OR

Hiking Trails near Pacific City OR

Hiking Trails near Lincoln City OR

Hiking Trails near Newport OR

Hiking Trails near Florence OR

County Parks

County Parks in Clatsop County OR

County Parks in Tillamook County OR

County Parks in Lincoln County OR

Snowshoeing

Snowshoeing near Astoria OR

Snowshoeing near Tillamook OR

Snowshoeing near Pacific City OR

Snowshoeing near Lincoln City OR

Snowshoeing near Newport OR

Snowshoeing near Florence OR

Cross Country Skiing

Cross Country Skiing near Astoria OR

Cross Country Skiing near Tillamook OR

Cross Country Skiing near Pacific City OR

Cross Country Skiing near Lincoln City OR

Cross Country Skiing near Newport OR

Cross Country Skiing near Florence OR

Hiking Clubs

Hiking Clubs near Astoria OR

Hiking Clubs near Tillamook OR

Hiking Clubs near Pacific City OR

Hiking Clubs near Lincoln City OR

Hiking Clubs near Newport OR

Hiking Clubs near Florence OR

Portland

National Forests

Mount Hood National Forest Hiking Trails

National Wilderness Areas

Badger Creek Wilderness Area Hiking Trails

Mill Creek Wilderness Area Hiking Trails

Mount Hood Wilderness Area Hiking Trails

National Wilderness Study Areas

Table Rock Wilderness Study Area Hiking Trails

National Scenic Highways

Historic Columbia River Highway

Mt. Hood Scenic Byway

National Historical Parks and Historic Sites

Fort Vancouver Hiking Trails

Fort Vancouver National Historic Site Hiking Trails

McLoughlin House Hiking Trails

Vancouver National Historic Reserve Hiking Trails

National Historic and Scenic Trails Hiking Trails

Lewis and Clark National Historic Trail Hiking Trails

Oregon National Historic Trail Hiking Trails

National Wildlife Refuges

Lewis and Clark National Wildlife Refuge Hiking Trails

Tualatin River National Wildlife Refuge Hiking Trails

Wapato Lake National Wildlife Refuge Hiking Trails

National Wild & Scenic Rivers

Clackamas River Hiking Trails

Collawash River Hiking Trails

Roaring River Hiking Trails

Salmon River Hiking Trails

Sandy River Hiking Trails

South Fork Roaring River Hiking Trails

Zigzag River Hiking Trails

State Park

Ainsworth State Park Hiking Trails

Guy W. Talbot State Park Hiking Trails

L. L. Stub Stewart State Park Hiking Trails

Milo McIver State Park Hiking Trails

Molalla River State Park Hiking Trails

Rooster Rock State Park Hiking Trails

State Forests

Tillamook State Forest Hiking Trails

State Trail

Banks-Vernonia State Trail Hiking Trails

Historic Columbia River Highway State Trail Hiking Trails

Scenic Viewpoint

Bald Peak State Scenic Viewpoint Hiking Trails

Bridal Veil Falls State Scenic Viewpoint Hiking Trails

Portland Women's Forum State Scenic Viewpoint Hiking Trails

Scenic Corridor

Crown Point State Scenic Corridor Hiking Trails

John B. Yeon State Scenic Corridor Hiking Trails

Sheridan State Scenic Corridor Hiking Trails

Recreation Site

Benson State Recreation Area Hiking Trails

Bonnie Lure State Recreation Area Hiking Trails

Dabney State Recreation Area Hiking Trails

Government Island State Recreation Area Hiking Trails

Lewis and Clark State Recreation Site Hiking Trails

Mary S. Young State Recreation Area Hiking Trails

Natural Area

George W. Joseph State Natural Area Hiking Trails

Shepperd's Dell State Natural Area Hiking Trails

Tryon Creek State Natural Area Hiking Trails

Heritage Site

Willamette Stone State Heritage Site Hiking Trails

Cities

Hiking Trails near Portland OR

Hiking Trails near Woodburn OR

County Parks

County Parks in Multnomah County OR

County Parks in Columbia County OR

County Parks in Washington County OR

County Parks in Clackamas County OR

County Parks in Yamhill County OR

Snowshoeing

Snowshoeing near Portland OR

Snowshoeing near Woodburn OR

Snowshoeing near Troutdale OR

Cross Country Skiing

Cross Country Skiing near Portland OR

Cross Country Skiing near Woodburn OR

Cross Country Skiing near Troutdale OR

Sno-Parks

Mt. Hood Sno-Parks

Mt. Hood Sno-Park

Timberline Sno-Park

Glacier View Sno-Park

Ski Bowl West Sno-Park

Ski Bowl East Sno-Park

Mirror Lake Sno-Park

Summit Ski Area Sno-Park

Government Camp Sno-Park

Government Camp Maintenance Station Sno-Park

Snow Bunny Lodge Sno-Park

Trillium Lake Sno-Park

Barlow Pass Sno-Park

Boy Scout Camp Sno-Park

White River West Sno-Park

White River East Sno-Park

Bennett Pass Sno-Park

Mt. Hood Meadows Sno-Park

Hood River Meadows Sno-Park

Teacup Lake Sno-Park

Pocket Creek Sno-Park

Little John Sno-Park

Cooper Spur Sno-Park

Frog Lake Sno-Park

Skyline Road Sno-Park

Hiking Clubs

Hiking Clubs near Portland OR

Hiking Clubs near Woodburn OR

Hiking Clubs near Troutdale OR

Columbia Gorge

National Forests

Mount Hood National Forest Hiking Trails

National Wilderness Areas

Badger Creek Wilderness Area Hiking Trails

Columbia Wilderness Area

Mount Hood Wilderness Area Hiking Trails

Salmon-Huckleberry Wilderness Area Hiking Trails

National Wilderness Study Areas

Lower John Day Wilderness Study Area Hiking Trails

North Pole Ridge Wilderness Study Area Hiking Trails

Thirtymile Wilderness Study Area Hiking Trails

National Scenic Highways

Historic Columbia River Highway

Mt. Hood Scenic Byway

National Scenic Areas

Columbia River Gorge National Scenic Area Hiking Trails

National Scenic Trails

Pacific Crest National Scenic Trail Hiking Trails

National Historic and Scenic Trails Hiking Trails

Lewis and Clark National Historic Trail Hiking Trails

Oregon National Historic Trail Hiking Trails

National Wild & Scenic Rivers

Eagle Creek Hiking Trails

Fifteenmile Creek Hiking Trails

Hood River (East Fork) Hiking Trails

Hood River (Middle Fork) Hiking Trails

State Trail

Historic Columbia River Highway State Trail Hiking Trails

State Park

Ainsworth State Park Hiking Trails

Guy W. Talbot State Park Hiking Trails

Mayer State Park Hiking Trails

Memaloose State Park Hiking Trails

Rooster Rock State Park Hiking Trails

Starvation Creek State Park Hiking Trails

Viento State Park Hiking Trails

White River Falls State Park Hiking Trails

Scenic Viewpoint

Bridal Veil Falls State Scenic Viewpoint Hiking Trails

Scenic Corridor

Crown Point State Scenic Corridor Hiking Trails

John B. Yeon State Scenic Corridor Hiking Trails

Sheridan State Scenic Corridor Hiking Trails

Recreation Site

Lewis and Clark State Recreation Site Hiking Trails

Benson State Recreation Area Hiking Trails

Deschutes River State Recreation Area Hiking Trails

Koberg Beach State Recreation Site Hiking Trails

Natural Areas

George W. Joseph State Natural Area Hiking Trails

Seneca Fouts Memorial State Natural Area Hiking Trails

Shepperd's Dell State Natural Area Hiking Trails

Vinzenz Lausmann Memorial State Natural Area Hiking Trails

Wygant State Natural Area Hiking Trails

Boat launch

Heritage Landing (Deschutes) Hiking Trails

Cities

Hiking Trails in the Columbia Gorge OR

Hiking Trails near Troutdale OR

Hiking Trails near North Bonneville OR

Hiking Trails near Hood River OR

Hiking Trails near The Dalles OR

Hiking Trails near Arlington OR

County Parks

County Parks in Multnomah County OR

County Parks in Hood River County OR

County Parks in Clackamas County OR

County Parks in Wasco County OR

County Parks in Sherman County OR

County Parks in Gilliam County OR

Snowshoeing

Snowshoeing near Columbia Gorge OR

Snowshoeing near North Bonneville OR

Snowshoeing near Hood River OR

Snowshoeing near The Dalles OR

Snowshoeing near Arlington OR

Cross Country Skiing

Cross Country Skiing near Columbia Gorge OR

Cross Country Skiing near North Bonneville OR

Cross Country Skiing near Hood River OR

Cross Country Skiing near The Dalles OR

Cross Country Skiing near Arlington OR

Hiking Clubs

Hiking Clubs in the Columbia Gorge OR

Hiking Clubs near North Bonneville OR

Hiking Clubs near Hood River OR

Hiking Clubs near The Dalles OR

Hiking Clubs near Arlington OR

Northeastern

National Forests

Malheur National Forest Hiking Trails

Umatilla National Forest Hiking Trails

Wallowa-Whitman National Forest Hiking Trails

National Wilderness Areas

Eagle Cap Wilderness Area Hiking Trails

Hells Canyon Wilderness Area Hiking Trails

Monument Rock Wilderness Area Hiking Trails

North Fork John Day Wilderness Area Hiking Trails

North Fork Umatilla Wilderness Area Hiking Trails

Wenaha-Tucannon Wilderness Area Hiking Trails

National Wilderness Study Areas

Homestead Wilderness Study Area Hiking Trails

Mcgraw Creek Wilderness Study Area Hiking Trails

Sheep Mountain Wilderness Study Area Hiking Trails

National Recreation Areas

Hells Canyon National Recreation Area Hiking Trails

National Scenic Highways

Hells Canyon Scenic Byway

National Historical Parks and Historic Sites

Nez Perce National Historical Park Hiking Trails

National Historic and Scenic Trails Hiking Trails

Lewis and Clark National Historic Trail Hiking Trails

Oregon National Historic Trail Hiking Trails

National Wildlife Refuges

Cold Springs National Wildlife Refuge Hiking Trails

Mid-Columbia River National Wildlife Refuge Hiking Trails Complex

Umatilla National Wildlife Refuge Hiking Trails

National Wild & Scenic Rivers

Grande Ronde River Hiking Trails

Imnaha River Hiking Trails

John Day River Hiking Trails

Joseph Creek Hiking Trails

Lostine River Hiking Trails

Minam River Hiking Trails

North Fork John Day River Hiking Trails

North Powder River Hiking Trails

Powder River Hiking Trails

Snake River Hiking Trails

South Fork John Day River Hiking Trails

Wallowa River Oregon Hiking Trails

Wenaha River Hiking Trails

State Park

Bates State Park Hiking Trails

Catherine Creek State Park Hiking Trails

Hat Rock State Park Hiking Trails

Lake Owyhee State Park Hiking Trails

Wayside

Red Bridge State Wayside Hiking Trails

Scenic Corridor

Battle Mountain Forest State Scenic Corridor Hiking Trails

Blue Mountain Forest State Scenic Corridor Hiking Trails

Ukiah-Dale Forest State Scenic Corridor Hiking Trails

Unity Forest State Scenic Corridor Hiking Trails

Wallowa Lake Highway Forest State Scenic Corridor Hiking Trails

Rest Area

Wallowa River Rest Area Hiking Trails

Recreation Site

Clyde Holliday State Recreation Site Hiking Trails

Ontario State Recreation Site Hiking Trails

Unity Lake State Recreation Site Hiking Trails

Recreation Area

Farewell Bend State Recreation Area Hiking Trails

Hilgard Junction State Recreation Area Hiking Trails

Minam State Recreation Area Hiking Trails

Wallowa Lake State Recreation Area Hiking Trails

Heritage Site

Iwetemlaykin State Heritage Site Hiking Trails

Kam Wah Chung State Heritage Site Hiking Trails

Heritage Area

Emigrant Springs State Heritage Area Hiking Trails

Sumpter Valley Dredge State Heritage Area Hiking Trails

Cities

Hiking Trails near Hermiston OR

Hiking Trails near Tollgate OR

Hiking Trails near Milton-Freewater OR

Hiking Trails near Troy OR

Hiking Trails near Pendleton OR

Hiking Trails near La Grande OR

Hiking Trails near North Powder OR

Hiking Trails near Baker City OR

Hiking Trails near Wallowa OR

Hiking Trails near Joseph OR

Hiking Trails near Ontario OR

Hiking Trails near John Day OR

Hiking Trails near Mitchell OR

County Parks

County Parks in Morrow County OR

County Parks in Umatilla County OR

County Parks in Union County OR

County Parks in Baker County OR

County Parks in Wallowa County OR

Snowshoeing

Snowshoeing near Hermiston OR

Snowshoeing near Tollgate OR

Snowshoeing near Milton-Freewater OR

Snowshoeing near Troy OR

Snowshoeing near Pendleton OR

Snowshoeing near La Grande OR

Snowshoeing near North Powder OR

Snowshoeing near Baker City OR

Snowshoeing near Wallowa OR

Snowshoeing near Joseph OR

Snowshoeing near Ontario OR

Snowshoeing near John Day OR

Snowshoeing near Mitchell OR

Cross Country Skiing

Cross Country Skiing near Hermiston OR

Cross Country Skiing near Tollgate OR

Cross Country Skiing near Milton-Freewater OR

Cross Country Skiing near Troy OR

Cross Country Skiing near Pendleton OR

Cross Country Skiing near La Grande OR

Cross Country Skiing near North Powder OR

Cross Country Skiing near Baker City OR

Cross Country Skiing near Wallowa OR

Cross Country Skiing near Joseph OR

Cross Country Skiing near Ontario OR

Cross Country Skiing near John Day OR

Cross Country Skiing near Mitchell OR

Sno-Parks

Northeastern Oregon Sno-Parks

Anthony Lake Area Sno-Park

Dixie Mountain Sno-Park

Starr Ridge Sno-Park

Idlewild Sno-Park

Four Corners Sno-Park

Salt Creek Summit Sno-Park

Tollgate Sno-Park

Langdon Lake Sno-Park

Milepost 20 Sno-Park

Morning Creek Sno-Park

Spout Springs Ski Area Sno-Park

Milepost 22 Sno-Park

Woodland Sno-Park

Horseshoe Prairie Road Sno-Park

Andies Prairie Sno-Park

Milepost 27 Sno-Park

Oregon Trail - Blue Mountain Crossing Sno-Park

Mt. Emily Sno-Park

Clear Creek Sno-Park

Ferguson Ridge Sno-Park

Catherine Creek Sno-Park

Huddleston Sno-Park

Blue Mountain Summit Sno-Park

Hiking Clubs

Hiking Clubs near Hermiston OR

Hiking Clubs near Tollgate OR

Hiking Clubs near Milton-Freewater OR

Hiking Clubs near Troy OR

Hiking Clubs near Pendleton OR

Hiking Clubs near La Grande OR

Hiking Clubs near North Powder OR

Hiking Clubs near Baker City OR

Hiking Clubs near Wallowa OR

Hiking Clubs near Joseph OR

Hiking Clubs near Ontario OR

Hiking Clubs near John Day OR

Hiking Clubs near Mitchell OR

Willamette Valley

National Forests

Willamette National Forest Hiking Trails

National Wilderness Areas

Diamond Peak Wilderness Area Hiking Trails

Menagerie Wilderness Area Hiking Trails

Middle Santiam Wilderness Area Hiking Trails

National Wilderness Study Areas

Table Rock Wilderness Study Area Hiking Trails

National Scenic Highways

McKenzie Pass-Santiam Pass Scenic Byway

West Cascades Scenic Byway

National Wildlife Refuges

Ankeny National Wildlife Refuge Hiking Trails

Baskett Slough National Wildlife Refuge Hiking Trails

Willamette Valley National Wildlife Refuge Hiking Trails Complex

William L. Finley National Wildlife Refuge Hiking Trails

National Wild & Scenic Rivers

Elkhorn Creek Hiking Trails

McKenzie River Hiking Trails

North Fork Middle Fork Willamette River Hiking Trails

Quartzville Creek Hiking Trails

Wayside

Alderwood State Wayside Hiking Trails

Holman State Wayside Hiking Trails

Washburne State Wayside Hiking Trails

State Park

Cascadia State Park Hiking Trails

Elijah Bristow State Park Hiking Trails

Silver Falls State Park Hiking Trails

State Capitol State Park Hiking Trails

Willamette Mission State Park Hiking Trails

State Forests

McDonald State Forest Hiking Trails

Santiam State Forest Hiking Trails

State Nursery

Dwight Phipps State Forest Nursery

Rest Area

Maples Rest Area Hiking Trails

Recreation Site

Dexter State Recreation Site Hiking Trails

Fall Creek State Recreation Site Hiking Trails

Jasper State Recreation Site Hiking Trails

Lowell State Recreation Site Hiking Trails

Maud Williamson State Recreation Site Hiking Trails

Sarah Helmick State Recreation Site Hiking Trails

Recreation Area

Detroit Lake State Recreation Area Hiking Trails

North Santiam State Recreation Area Hiking Trails

Natural Site

Erratic Rock State Natural Site Hiking Trails

State Natural Area Hiking Trails

Tryon Creek State Natural Area Hiking Trails

Heritage Site

Thompson's Mills State Heritage Site Hiking Trails

Heritage Area

Champoeg State Heritage Area Hiking Trails

Fort Yamhill State Heritage Area Hiking Trails

Boat launch

Mongold Day-Use Area Hiking Trails

Cities

Hiking Trails near Salem OR

Hiking Trails near Corvallis OR

Hiking Trails near Sweet Home OR

Hiking Trails near Idanha OR

Hiking Trails near McKenzie Bridge OR

Hiking Trails near Eugene OR

County Parks

County Parks in Yamhill County OR

County Parks in Clackamas County OR

County Parks in Polk County OR

County Parks in Marion County OR

County Parks in Benton County OR

County Parks in Linn County OR

Snowshoeing

Snowshoeing near Salem OR

Snowshoeing near Corvallis OR

Snowshoeing near Sweet Home OR

Snowshoeing near Idanha OR

Snowshoeing near McKenzie Bridge OR

Snowshoeing near Eugene OR

Cross Country Skiing

Cross Country Skiing near Salem OR

Cross Country Skiing near Corvallis OR

Cross Country Skiing near Sweet Home OR

Cross Country Skiing near Idanha OR

Cross Country Skiing near McKenzie Bridge OR

Cross Country Skiing near Eugene OR

Sno-Parks

Santiam Pass Oregon Sno-Parks

Tombstone Summit Sno-Park

Lava Lake Sno-Park

Little Nash Sno-Park

Maxwell Butte Sno-Park

Big Springs Sno-Park

Ikenick Sno-Park

Potato Hill Sno-Park

Ray Benson Sno-Park

Santiam Pass Sno-Park

Willamette Pass Sno-Parks

Willamette Pass Sno-Park

Salt Creek Falls Sno-Park

Waldo Lake Road Sno-Park

Gold Lake Road Sno-Park

Junction Sno-Park

Crescent Lake Sno-Park

Hiking Clubs

Hiking Clubs near Salem OR

Hiking Clubs near Corvallis OR

Hiking Clubs near Sweet Home OR

Hiking Clubs near Idanha OR

Hiking Clubs near McKenzie Bridge OR

Hiking Clubs near Eugene OR

Central Oregon

National Monuments

John Day Fossil Beds National Monument Hiking Trails

National Forests

Deschutes National Forest Hiking Trails

Malheur National Forest Hiking Trails

Ochoco National Forest Hiking Trails

National Wilderness Areas

Black Canyon Wilderness Area Hiking Trails

Bridge Creek Wilderness Area Hiking trails

Diamond Peak Wilderness Area Hiking Trails

Mount Jefferson Wilderness Area Hiking Trails

Mount Washington Wilderness Area Hiking Trails

Three Sisters Wilderness Area Hiking Trails

Waldo Lake Wilderness Area Hiking Trails

National Wilderness Study Areas

Aldrich Mountain Wilderness Study Area Hiking Trails

Cougar Well Wilderness Study Area Hiking Trails

Deschutes Canyon-Steelhead Falls Wilderness Study Area Hiking Trails

Gerry Mountain Wilderness Study Area Hiking Trails

Hampton Butte Wilderness Study Area Hiking Trails

Lower John Day Wilderness Study Area Hiking Trails

Malheur River-Bluebucket Creek Wilderness Study Area Hiking Trails

North Fork Wilderness Study Area Hiking Trails

North Pole Ridge Wilderness Study Area Hiking Trails

Pats Cabin Wilderness Study Area Hiking Trails

Sand Hollow Wilderness Study Area Hiking Trails

South Fork Wilderness Study Area Hiking Trails

Spring Basin Wilderness Study Area Hiking Trails

Sutton Mountain Wilderness Study Area Hiking Trails

Thirtymile Wilderness Study Area Hiking Trails

Western Juniper Wilderness Study Area Hiking Trails

National Wild & Scenic Rivers

Big Marsh Creek Hiking Trails

Crescent Creek Hiking Trails

Crooked River Oregon

Deschutes River Hiking Trails

Imnaha River Hiking Trails

John Day River Hiking Trails

Little Deschutes River Hiking Trails

Metolius River Hiking Trails

North Fork Crooked River Hiking Trails

White River Hiking Trails

Whychus Creek (formerly Squaw Creek) Hiking Trails

National Grasslands

Crooked River National Grassland Hiking Trails

National Scenic Highways

Cascade Lakes Scenic Byway

National Scenic Trails

Pacific Crest National Scenic Trail Hiking Trails

State Park

Cottonwood Canyon State Park Hiking Trails

La Pine State Park Hiking Trails

Prineville Reservoir State Park Hiking Trails

Smith Rock State Park Hiking Trails

The Cove Palisades State Park Hiking Trails

Tumalo State Park Hiking Trails

State Fish Hatchery

Wizard Falls State Fish Hatchery

Scenic Viewpoint

Cline Falls State Scenic Viewpoint Hiking Trails

Ochoco State Scenic Viewpoint Hiking Trails

Peter Skene Ogden State Scenic Viewpoint Hiking Trails

Pilot Butte State Scenic Viewpoint Hiking Trails

Natural Area

Fort Rock State Natural Area Hiking Trails

National Historic Landmark

Fort Rock Cave Hiking Trails

Wayside

Dyer State Wayside OR Hiking Trails

Cities

Hiking Trails near Redmond OR

Hiking Trails near Bend OR

Hiking Trails near Prineville OR

County Parks

County Parks in Lane County OR

County Parks in Douglas County OR

County Parks in Jefferson County OR

County Parks in Wheeler County OR

County Parks in Deschutes County OR

County Parks in Crook County OR

Snowshoeing

Snowshoeing near Redmond OR

Snowshoeing near Bend OR

Snowshoeing near Prineville OR

Cross Country Skiing

Cross Country Skiing near Redmond OR

Cross Country Skiing near Bend OR

Cross Country Skiing near Prineville OR

Hiking Clubs

Hiking Clubs near Redmond OR

Hiking Clubs near Bend OR

Hiking Clubs near Prineville OR

Sno-Parks

Central Oregon Sno-Parks

Sled Hill / Marks Creek Sno-Park

Bandit Springs Sno-Park

Ochoco Divide Sno-Park

Virginia Meissner Sno-Park

Wanoga Sno-Park

Swampy Lake Sno-Park

Vista Butte Sno-Park

Dutchman Flat Sno-Park

Kapka Butte Sno-Park

Edison Butte Sno-Park

Three Creek Lake Road Sno-Park

Paulina Lake Sno-Park

East Lake Sno-Park

Walt Haring Sno-Park

Walton Lake Sno-Park

Southern Coast

National Monuments

Cascade-Siskiyou National Monument Hiking Trails

Rogue River-Siskiyou National Forest Hiking Trails

National Forest

Umpqua National Forest Hiking Trails

National Wilderness Areas

Boulder Creek Wilderness Area Hiking Trails

Grassy Knob Wilderness Area Hiking Trails

Wild Rogue Wilderness Area Hiking Trails

National Recreation Areas

Oregon Dunes National Recreation Area

National Scenic Highways

Pacific Coast Scenic Byway

National Estuarine Research Reserves

South Slough National Estuarine Research Reserve Hiking Trails

National Wildlife Refuges

Bandon Marsh National Wildlife Refuge Hiking Trails

Oregon Islands National Wildlife Refuge Hiking Trails

National Wild & Scenic Rivers

Chetco River Hiking Trails

Elk River Hiking Trails

River Styx Cave Creek Hiking Trails

Rogue River Hiking Trails

Upper Rogue Hiking Trails

State Parks

Jessie M. Honeyman Memorial State Park Hiking Trails

Umpqua Lighthouse State Park Hiking Trails

Scenic Corridor

Bolon Island Tideways State Scenic Corridor Hiking Trails

Wayside

Hoffman Memorial State Wayside Hiking Trails

State Park

Alfred A. Loeb State Park Hiking Trails

Bullards Beach State Park Hiking Trails

Cape Arago State Park Hiking Trails

Cape Blanco State Park Hiking Trails

Humbug Mountain State Park Hiking Trails

Port Orford Heads State Park Hiking Trails

Shore Acres State Park Hiking Trails

Sunset Bay State Park Hiking Trails

William M. Tugman State Park Hiking Trails

State Fish Hatchery

Elk River State Fish Hatchery

Scenic Viewpoint

Face Rock State Scenic Viewpoint Hiking Trails

Pistol River State Scenic Viewpoint Hiking Trails

Scenic Corridor

Cape Sebastian State Scenic Corridor Hiking Trails

Samuel H. Boardman State Scenic Corridor Hiking Trails

<u>Umpqua State Scenic Corridor Hiking Trails</u>

Recreation Site

Arizona Beach State Recreation Site Hiking Trails

Crissey Field State Recreation Site Hiking Trails

McVay Rock State Recreation Site Hiking Trails

Otter Point State Recreation Site Hiking Trails

Paradise Point State Recreation Site Hiking Trails

Seven Devils State Recreation Site Hiking Trails

Winchuck State Recreation Site Hiking Trails

Harris Beach State Recreation Area Hiking Trails

Natural Site

Coquille Myrtle Grove State Natural Site Hiking Trails

Natural Area

Bandon State Natural Area Hiking Trails

Golden and Silver Falls State Natural Area Hiking Trails

Geisel Monument State Heritage Site Hiking Trails

Cities

Hiking Trails near Reedsport OR

Hiking Trails near Coos Bay OR

Hiking Trails near Bandon OR

Hiking Trails near Port Orford OR

Hiking Trails near Gold Beach OR

Hiking Trails near Brookings OR

County Parks

County Parks in Lane County OR

County Parks in Douglas County OR

County Parks in Coos County OR

Snowshoeing

Snowshoeing near Reedsport OR

Snowshoeing near Coos Bay OR

Snowshoeing near Bandon OR

Snowshoeing near Port Orford OR

Snowshoeing near Gold Beach OR

Snowshoeing near Brookings OR

Cross Country Skiing

Cross Country Skiing near Reedsport OR

Cross Country Skiing near Coos Bay OR

Cross Country Skiing near Bandon OR

Cross Country Skiing near Port Orford OR

Cross Country Skiing near Gold Beach OR

Cross Country Skiing near Brookings OR

Hiking Clubs

Hiking Clubs near Reedsport OR

Hiking Clubs near Coos Bay OR

Hiking Clubs near Bandon OR

Hiking Clubs near Port Orford OR

Hiking Clubs near Gold Beach OR

Hiking Clubs near Brookings OR

Southern Oregon

National Parks

Crater Lake National Park Hiking Trails

National Monuments

Cascade-Siskiyou National Monument Hiking Trails

Newberry Volcanic National Monument Hiking Trails

Oregon Caves National Monument Hiking Trails

National Wilderness Areas

Kalmiopsis Wilderness Area Hiking Trails

Rogue-Umpqua Divide Wilderness Area Hiking Trails

Wild Rogue Wilderness Area Hiking Trails

National Scenic Highways

Rogue-Umpqua Scenic Byway

Volcanic Legacy Scenic Byway

National Scenic Trails

Pacific Crest National Scenic Trail Hiking Trails

National Wild & Scenic Rivers

Illinois River Hiking Trails

North Umpqua River Hiking Trails

Wayside

Chandler State Wayside Hiking Trails

Tub Springs State Wayside Hiking Trails

State Park

Collier Memorial State Park Hiking Trails

Illinois River Forks State Park Hiking Trails

State Fish Hatchery

Klamath State Fish Hatchery

State Trail

OCE Woods Line State Trail Hiking Trails

Scenic Viewpoint

Prospect State Scenic Viewpoint Hiking Trails

Scenic Corridor

Booth State Scenic Corridor Hiking Trails

Recreation Site

Casey State Recreation Site Hiking Trails

Jackson F. Kimball State Recreation Site Hiking Trails

TouVelle State Recreation Site Hiking Trails

Recreation Area

Goose Lake State Recreation Area Hiking Trails

Joseph H. Stewart State Recreation Area Hiking Trails

Valley of the Rogue State Recreation Area Hiking Trails

Heritage Site

Golden State Heritage Site Hiking Trails

Wolf Creek Inn State Heritage Site Hiking Trails

Cities

Hiking Trails near Roseburg OR

Hiking Trails near Grants Pass OR

Hiking Trails near Medford OR

Hiking Trails near Ashland OR

Hiking Trails near Siskiyou OR

Hiking Trails near Klamath Falls OR

County Parks

County Parks in Curry County OR

County Parks in Douglas County OR

County Parks in Josephine County OR

County Parks in Jackson County OR

County Parks in Klamath County OR

Snowshoeing

Snowshoeing near Roseburg OR

Snowshoeing near Grants Pass OR

Snowshoeing near Medford OR

Snowshoeing near Ashland OR

Snowshoeing near Siskiyou OR

Snowshoeing near Klamath Falls OR

Cross Country Skiing

Cross Country Skiing near Roseburg OR

Cross Country Skiing near Grants Pass OR

Cross Country Skiing near Medford OR

Cross Country Skiing near Ashland OR

Cross Country Skiing near Siskiyou OR

Cross Country Skiing near Klamath Falls OR

Sno-Parks

Crater Lake Sno-Parks

Mt. Thielsen Sno-Park

Cinnamon Butte Sno-Park

North Crater Lake Sno-Park

South Diamond Sno-Park

Three Lakes (West Diamond Lake) Sno-Park

Claude Lewis Trailhead Sno-Park

Farewell Bend Sno-Park

Union Creek Sno-Park

Thousand Springs Sno-Park

Annie Creek Sno-Park

Lake of the Woods/Siskiyou Summit Sno-Parks

Summer Homes Sno-Park

Fish Lake Sno-Park

Lake of the Woods Summit Sno-Park

Ichabod Spring Sno-Park

Four Mile Lake Road Sno-Park

Rainbow Bay Sno-Park

Great Meadows Sno-Park

Dead Indian Sno-Park

Buck Prairie Sno-Park

Big Elk Sno-Park

Mt. Ashland Sno-Park

Page Mountain Sno-Park

Hiking Clubs

Hiking Clubs near Roseburg OR

Hiking Clubs near Grants Pass OR

Hiking Clubs near Medford OR

Hiking Clubs near Ashland OR

Hiking Clubs near Siskiyou OR

Hiking Clubs near Klamath Falls OR

South Central/Southeastern

National Forests

Fremont-Winema National Forest Hiking Trails

Klamath National Forest Hiking Trails

Umpqua National Forest Hiking Trails

National Wilderness Areas

Boulder Creek Wilderness Area Hiking Trails

Gearhart Mountain Wilderness Area Hiking Trails

Mount Thielsen Wilderness Area Hiking Trails

Mountain Lakes Wilderness Area Hiking Trails

Red Buttes Wilderness Area Hiking Trails

Sky Lakes Wilderness Area Hiking Trails

Strawberry Mountain Wilderness Area Hiking Trails

National Wilderness Study Areas

Abert Rim Wilderness Study Area Hiking Trails

Alvord Desert Wilderness Study Area Hiking Trails

Basque Hills Wilderness Study Area Hiking Trails

Beaver Dam Creek Wilderness Study Area Hiking Trails

Blitzen River Wilderness Study Area Hiking Trails

Blue Canyon Wilderness Study Area Hiking Trails

Blue Canyon Add-on Wilderness Study Area Hiking Trails

Bowden Hills Wilderness Study Area Hiking Trails

Brewer Spruce Wilderness Study Area Hiking Trails

Bridge Creek Wilderness Study Area Hiking Trails

Camp Creek Wilderness Study Area Hiking Trails

Castle Rock Wilderness Study Area Hiking Trails

Cedar Mountain Wilderness Study Area Hiking Trails

Clarks Butte Wilderness Study Area Hiking Trails

Cottonwood Creek Wilderness Study Area Hiking Trails

Devils Garden Lava Bed Wilderness Study Area Hiking Trails

Diablo Mountain Wilderness Study Area Hiking Trails

Disaster Peak Wilderness Study Area Hiking Trails

Douglas-Fir Wilderness Study Area Hiking Trails

Dry Creek Wilderness Study Area Hiking Trails

Dry Creek Buttes Wilderness Study Area Hiking Trails

East Alvord Wilderness Study Area Hiking Trails

Fifteenmile Creek Wilderness Study Area Hiking Trails

Fish Creek Rim Wilderness Study Area Hiking Trails

Four Craters Lava Bed Wilderness Study Area Hiking Trails

Gold Creek Wilderness Study Area Hiking Trails

Guano Creek Wilderness Study Area Hiking Trails

Hawk Mountain Wilderness Study Area Hiking Trails

Heath Lake Wilderness Study Area Hiking Trails

High Steens Wilderness Study Area Hiking Trails

Home Creek Wilderness Study Area Hiking Trails

Honeycombs Wilderness Study Area Hiking Trails

Indian Creek Wilderness Study Area Hiking Trails

Jordan Craters Wilderness Study Area Hiking Trails

Little Sink Wilderness Study Area Hiking Trails

Lookout Butte Wilderness Study Area Hiking Trails

Lost Forest Wilderness Study Area Hiking Trails

Lower Owyhee Canyon Wilderness Study Area Hiking Trails

Lower Stonehouse Wilderness Study Area Hiking Trails

Mahogany Ridge Wilderness Study Area Hiking Trails

Malheur River-Bluebucket Creek Wilderness Study Area Hiking Trails

Mountain Lakes Wilderness Study Area Hiking Trails

Oregon Canyon Wilderness Study Area Hiking Trails

Orejana Canyon Wilderness Study Area Hiking Trails

Owyhee Breaks Wilderness Study Area Hiking Trails

Owyhee River Canyon Wilderness Study Area Hiking Trails

Palomino Hills Wilderness Study Area Hiking Trails

Pine Creek Wilderness Study Area Hiking Trails

Pueblo Mountains Wilderness Study Area Hiking Trails

Red Mountain Wilderness Study Area Hiking Trails

Rincon Wilderness Study Area Hiking Trails

Saddle Butte Wilderness Study Area Hiking Trails

Sage Hen Hills Wilderness Study Area Hiking Trails

Sand Dunes Wilderness Study Area Hiking Trails

Sheep Gulch Wilderness Study Area Hiking Trails

Sheepshead Mountains Wilderness Study Area Hiking Trails

Slocum Creek Wilderness Study Area Hiking Trails

South Fork Donner and Blitzen Wilderness Study Area Hiking Trails

Spaulding Wilderness Study Area Hiking Trails

Sperry Creek Wilderness Study Area Hiking Trails

Squaw Ridge Lava Bed Wilderness Study Area Hiking Trails

Stonehouse Wilderness Study Area Hiking Trails

Table Mountain Wilderness Study Area Hiking Trails

Twelvemile Creek Wilderness Study Area Hiking Trails

Upper Leslie Gulch Wilderness Study Area Hiking Trails

Upper West Little Owyhee Wilderness Study Area Hiking Trails

West Peak Wilderness Study Area Hiking Trails

Wild Horse Basin Wilderness Study Area Hiking Trails

Wildcat Canyon Wilderness Study Area Hiking Trails

Willow Creek Wilderness Study Area Hiking Trails

Winter Range Wilderness Study Area Hiking Trails

National Outstanding Natural Areas

Diamond Craters Outstanding Natural Areas Hiking Trails

National Scenic Highways

Outback Scenic Byway

National Scenic Trails

Pacific Crest National Scenic Trail Hiking Trails

National Wildlife Refuges

Bear Valley National Wildlife Refuge Hiking Trails

Hart Mountain National Wildlife Refuge Hiking Trails

Klamath Basin National Wildlife Refuge Hiking Trails Complex

Klamath Marsh National Wildlife Refuge Hiking Trails

Malheur National Wildlife Refuge Hiking Trails

McKay Creek National Wildlife Refuge Hiking Trails

Sheldon-Hart Mountain National Wildlife Refuge Hiking Trails Complex

Upper Klamath National Wildlife Refuge Hiking Trails

National Recreation Areas

Hells Canyon National Recreation Area Hiking Trails

Oregon Dunes National Recreation Area

National Wild & Scenic Rivers

Donner und Blitzen River Hiking Trails

Fish Creek Hiking Trails

Kiger Creek Hiking Trails

Klamath River Oregon Hiking Trails

Little Wildhorse Creek Hiking Trails

Malheur River Hiking Trails

North Fork Malheur River Hiking Trails

North Fork Owyhee River Hiking Trails

North Fork Sprague River Hiking Trails

Owyhee River Hiking Trails

Sycan River Hiking Trails

West Little Owyhee River Hiking Trails

Wildhorse Creek Hiking Trails

Natural Area

Succor Creek State Natural Area Hiking Trails

Heritage Site

Frenchglen Hotel State Heritage Site Hiking Trails

Pete French Round Barn State Heritage Site Hiking Trails

Cities

Hiking Trails near Burns OR

Hiking Trails near Lakeview OR

Hiking Trails near Jordan Valley OR

Hiking Trails near French Glen OR

County Parks

County Parks in Lake County OR

County Parks in Harney County OR

County Parks in Malheur County OR

Snowshoeing

Snowshoeing near Burns OR

Snowshoeing near Lakeview OR

Snowshoeing near Jordan Valley OR

Snowshoeing near French Glen OR

Cross Country Skiing

Cross Country Skiing near Burns OR

Cross Country Skiing near Lakeview OR

Cross Country Skiing near Jordan Valley OR

Cross Country Skiing near French Glen OR

Sno-Parks

Southeastern Oregon Sno-Parks

Quartz Mountain Sno-Park

Warner Mountain Ski Area Sno-Park

Camas Sno-Park

Hiking Clubs

Hiking Clubs near Burns OR

Hiking Clubs near Lakeview OR

Hiking Clubs near Jordan Valley OR

Hiking Clubs near French Glen OR

ADA Accessible

ADA Accessible Parks Oregon

Wheelchair Accessible Trails Oregon

Wheelchair Accessible Camping Oregon

Wheelchair Accessible Fishing Oregon

Hiking Clubs and Organizations

Hiking Clubs in Oregon

Hiking Organizations in Oregon

Oregon

How Presari Was Created

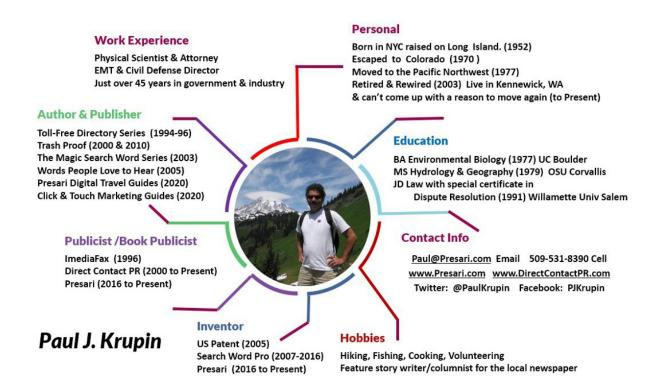
Paul J. Krupin was born in New York City and raised in Franklin Square on Long Island. His grandparents owned a toy store called Sokol's on Steinway Street in Astoria.

He was introduced to the joys of the outdoors as a child. His parents were active members of the Quackpots - a local chapter of a family RV camping group that was part of the National Camping and Hiker's Association. Quackpots stood for Long Island Ducks and Potatoes.



He retired after 28 years of diverse professional government and industry experience in a variety of technology and project management disciplines at complex industrial, nuclear, waste management

facilities. He worked as a hydrologist, environmental protection specialist and attorney for the State of Oregon, U.S. Department of Interior, U.S. Department of Agriculture, U.S. Department of Energy, state, county and local agencies, professional organizations, and private industry. He was an emergency medical technician (EMT) and a County Civil Defense Director in Idaho.




He created his first web site in 1993 after a local librarian said she liked his early books and though it would be a good idea to get them on the Internet. He compiled and published what became a widely known media e-mail database called The US All Media E-Mail Directory.

In 1996, he co-created, with Don Short of One World Telecommunications, IMEDIAFAX-The Internet to Media Fax Service a custom programmed online service that allowed people to create their own custom targeted media lists and transmit news releases. Krupin's company, Direct Contact PR, focused on targeted PR using email. His clients included book authors from every genre and creative entrepreneurs of all types.


He got to work with top-tier authors like Jack Canfield and Mark Victor Hansen of Chicken Soup for the Soul, and bestselling authors Dan Brown, Dave Ramsey, Andy Andrews, Brian Tracy Joe Vitale, Zig Ziglar, hundreds of authors and publishing companies, independent films, mobile apps, Internet technology and industry events, hard news journalists to syndicated columnists to electronic newsletters and more.


He captured the best of the publicity techniques he developed and wrote the book Trash Proof News Releases (2000 and 2010) which can be downloaded for free here. This book contains lessons learned and techniques for getting media coverage that are still applicable and helpful today.



As a researcher and a publicist, Krupin like millions of others, had become totally enamored with Google. Between 1996 and 2002, he systematically developed rules for finding the best information online. In 2002 he wrote three books – The Magic Search Word series (Health, Jobs, and Scholarships), which described how to get the best information on the Internet using search engines.







Each book identified the best words to use to maximize the quality and relevance of the results. If you want to learn the core keyword strategy concepts that resulted in the development of Presari, you can download these books for free here.

In 2003 he teamed up with Don Short (President of One World Telecommunications) and using the rules in the Magic Search Word books, they created the original Search Word Pro web site, an Internet platform that automated the selection of search queries and improved results.



They received a patent in 2005 (U.S. Patent No. US 20030172061 A1 – Method and System for Creating Improved Search Queries). The site opened in 2005 and operated for the next twelve years.

Presari is an evolution of that technology. Between 2014 and 2016, Krupin focused on updating the process they developed to take advantage of the advances in the speed, storage and innovations in telecommunications technology.



He published over 160 Search Word Pro ebooks that search in five series (book marketing, business marketing, health, travel and technology). Each ebook was dedicated to a single topic and with multisearch engine capability built right in. No typing needed. You just pick it and click it. Each book searched just a handful of search engines – Google, Bing, SlideShare, YouTube and Pinterest.



The most common feedback from people was that they wanted to be able to use the technology themselves. Thousands of websites now had their own search engines. So Krupin went back to Short and they decided to try to create something new that allowed people to do whatever they wanted and reach the best sources of knowledge available.

Programming began in earnest in February 2016. Slowly and steadily, over a ten-month period of custom coding and experimentation, the Presari site evolved and took shape. The sites included are


hand-selected based on the quality and quantity of the knowledge they access, documented topical expertise, and highly curated content. often created by authors and expert contributors. They also included social media and news, media and podcasts, and much more. They optimized the site for smart phones so that Presari could be used on any portable or digital device with an Internet connection. It took almost a year and a half.


They turned the site on at 10:28 AM west coast time, at the very peak of the total eclipse of the sun on August 23, 2018.





In June 2019, Krupin utilized Presari to create a travel guide for a group trip to Peru to hike the Inca Trail and visit the Amazon Basin. The utility and usefulness of this white paper report triggered his interest in publishing with Presari.


Over Thanksgiving and Christmas 2019, to help some friends interested in traveling the national parks, he developed and refined the design of a series of Travel ebooks that search using Presari.













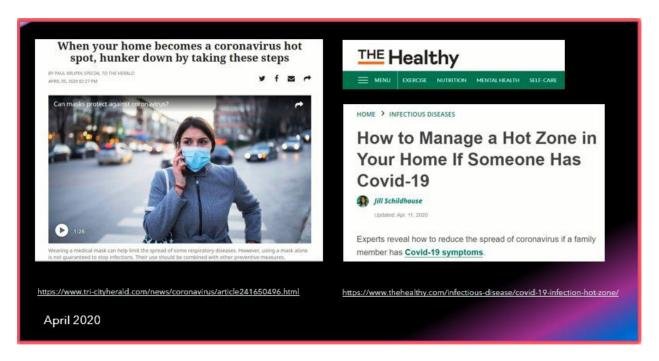






In January of 2020, he had just started using Presari to create several series of digital travel guides when the pandemic hit.

In early March, he got diverted when his daughter came home from Seattle and caught covid. He and his wife locked down the house and went into full quarantine. He used Presari to research how to keep people as safe as possible using the best information I could find.



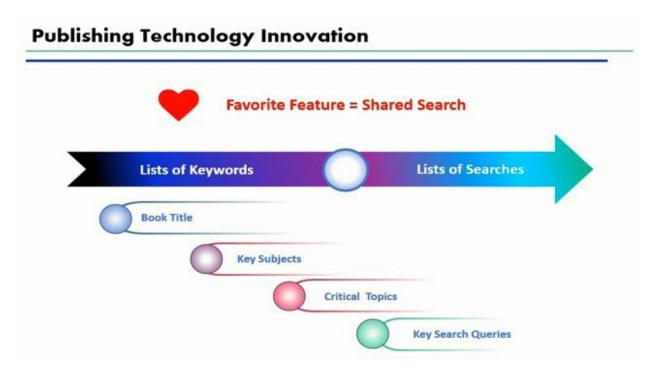
No one else got sick and since he wrote feature stories and columns weekly for the local newspaper, he wrote a series of covid articles including one on How to Operate a Home Hot Zone for the Tri-City Herald which was published in April 2020. This article was published widely across the country and triggered an article and interview with Reader's Digest. Here are the links

Home Hot Zone article

How to Manage a Hot Zone in Your Home If Someone Has Covid-19

BTW, you can share these links freely, especially if they are timely and helpful to anyone in need.

The pandemic iss forcing everyone to stay at home and work and be really innovative when it comes to making the best use of technology. So Krupin asked his programmer to help him develop the feature that Presari clients loved the most. It is called the Shared Search. Basically, it allows you to do a search for someone, and then deliver them a Presari page that allows them to get the information or results they need or want.



What they did was create a new technology that allow you to go from single keywords to lists of keywords and turn them into lists of searches. These in turn can be published and shared any number of ways.

You know the power of one good search. It can be magic.

Now imagine a comprehensive list of magic search words all focused on one or more really important topics of importance to decision-making, coupled with the ability to search and get the most current information across dozens of carefully selected purpose driven sources, in real time, from anywhere on your computer, your laptop, or your smart phone. This is what Presari does.

This ebook is a digital search guide designed to help you find out everything you need about a destination or location.

Copyright Page

© Copyright 2020 by Paul J. Krupin ALL RIGHTS RESERVED.

No part of this book may be reproduced in any form, or by any method, or stored in an electronic storage system, without the written permission of the publisher, except in the case of brief quotations in critical articles and reviews. Copying any part of this book for any purpose other than your own personal use is a violation of United States copyright law.

If you would like to do any of the above, please seek permission first by contacting us at:

Presari

Kennewick WA Tel: 509-582-5174

Questions and feedback to the author: Paul@Presari.com

Visit the website for further information: www.Presari.com

This book is sold as is, without warranty of any kind, either express or implied, respecting the contents of this book, including but not limited to implied warranties for the quality, performance, merchantability, or fitness for any purpose. Neither the author nor the publisher and its dealers or distributors shall be liable to the purchaser, or any other person or entity, with respect to liability, loss, or damage caused or alleged to have been caused directly or indirectly by this book.

Trademark and service mark terms used in this book are the property of the trademark holders. Use of a term in this book should not be regarded as affecting the validity of any trademark or service mark.

Acknowledgements

Special thanks to the Quackpots!

None of this would be possible had my parents Murray and Helene Krupin not instilled a love of the outdoors and taken the family camping when I was a child. They joined the Quackpots and triggered a love of the outdoors and a thirst for knowledge that has carried through to this very day.



I thank and acknowledge everyone who offered their support, interest, advice, enthusiasm, and willingness to help and contribute to me and this project.

Forty years later, I joined another camping group, the the Inter-Mountain Alpine Club (www.imacnw.org) in Tri-Cities. This amazing group, which was started over 75 years ago, continues provide enthusiastic leadership and devotion conserving the wildlands, encouraging people to get involved in hiking, backpacking, snowshoeing and skiing in central and eastern Washington.

In 2017 a small group of the members organized a trip to hike the Inca Trail in Peru. I used Presari to create a searchable itinerary for this trip. It was so helpful that it inspired the development of the Presari Digital Travel Guides. We achieved success and had a wonderful time.



The author coming over Dead Woman's Pass at 13, 846 feet elevation, on the Inca trail in Peru in June 2018.

Thank you all! You're wonderful!

Creating Presari would not have been possible without my many Direct Contact PR clients and colleagues. This is really a tribute to you. It is your creative efforts, the fruits of your labor, and the needs we still have before us that drove the creation of this learning device. I have learned so much by working with you to identify how to help people more, and it is a great pleasure to share with you something that can benefit so many others.

Special thanks to my pre-publication reviewers and editors: Jennette Green, Frank Kresen, Dr. Ken Mask,

Gail Kearns, Sarah Taylor, Bo Rinaldi, L. Diane Wolff, Shel Horowitz, Bonnie Britt, Steven Scott, Brian Schwartz, Susan Wingate, Jennifer 'JJ' Smith, Susan Robinson, Jonathan Bailor, Harry Friebel, Robert Skrob, Jerry D. Simmons, Jacqueline C. Simmonds, Jeff Alt, David FitzSimmons, Paulette Ensign, Lida LoPinto, Dana Lynn

Smith, John Jantsch, Don Short, Joshua Talent, Alexander White, Jamie Davidson, Barry Switzen, Dr. Bob

Rich, Don McBride, Rene Kahle, Carmen Sacco, T. Scott Gross, Ken McGowan, Michelle Orwin, Jim and Lynda

O'Connor, Jamie Saloff, Alan Canton, Gail Kearns, Cynthia Frank, Jeff Alt, Julie Benezet, Andrew Naugher, Mayapriya Long, Kitty Werner, Mitch Yoke, Doug Larimer, Dave Larimer, Katie Krupin, Janet Krupin, Nancy Krupin, Julian Smart, Lynne McDougal, Martin Sefl, and many more.

Special thanks to Laurie Williams and the Tri-City Herald for letting me write the outdoor column these past years. It is so enjoyable to get to write about what you love and share the joys of nature.

Presari evolved over many years. It's amazing to think that this little product helps give people easy access to some of the best and freely available creative work developed by creative people all over the world. But it really does. Sometimes good things really do come in small packages.

To all of you, I stand in admiration and say Bravo! Together may we create and share and help and improve the lives, the minds, bodies, hearts, and souls of people wherever they are found.

To those of you who respond to my posts on the many mailing lists and social media we are on together, thank you. Were it not for your questions, many of the techniques would not have been developed, the answers would have not been researched, and the technology would not have been created. Please keep on asking those questions!

To all you authors, publishers, app developers, inventors, speakers, artists, business people, and other incredibly creative people, thank you for bringing me your creative work and the fruits of your labor and for allowing me the honor to work with you.

To all, remember that human intelligence is needed to channel and focus artificial intelligence wisely.

It is a privilege to assist you and to know you.

Paul J. Krupin

Kennewick, Washington

Please Tell Me What You Think!

Did you like this ebook? Please send me your comments!

If you found this ebook helpful to you, please consider posting a review to Amazon, Apple or Goodreads! I will appreciate it greatly!

If you found some really amazing discoveries using by all means share them with me and let me know about your achievements!

And if you have any ideas or suggestions which can improve this for others, send me your comments. If the book is revised to capture your improvement, I will send you a free revised copy of the book with thanks and an acknowledgement for your contribution.

If you would like me to research a location or create a new ebook on a topic you are interested in, please let me know.

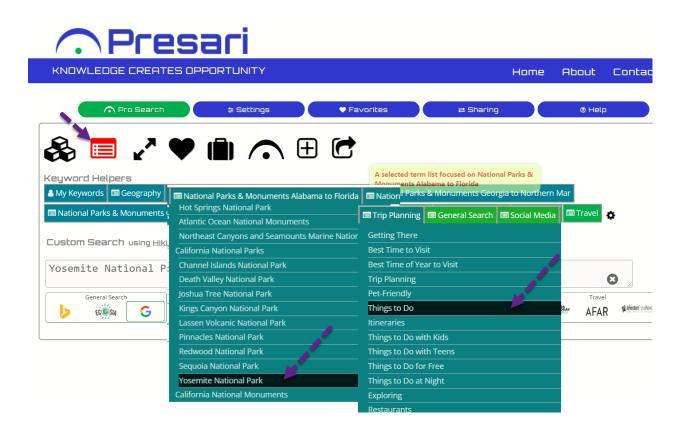
If you are interested in publishing with me or distributing any of these and other titles, please contact me.

Send your comments to me directly anytime at Paul @Presari.com

If you like this ebook, you can do much more by joining Presari.

Presari contains Keyword Helpers that operate improve online research using a restaurant menu approach to keyword selection. You can select any destination for keyword 1 and then select ant trip planning for keyword 2. The keyword helpers include all the National Parks, National Monuments, National Forests, Wilderness Areas, and much more in the US, Canada and many other top destinations.

You can also create and save your own list of destinations and do your own trip planning.



Join Presari and discover what knowledge can do to improve your life.